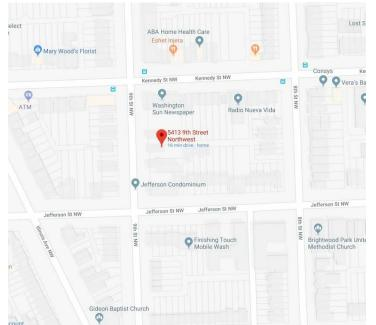


ZONING INFO

Address:	5413 9th ST NW WASHINGTON DC 20011
SSL:	2994 0026
Zoning:	RF-1
Historic District:	N/A
Lot Area:	2000 SF
Lot Width:	20 FT
ANC:	ANC 4D

	EXISTING	ALLOWED/REQ.	PROPOSED
Land Use:	VACANT		2-Unit
# of Stories:	NI/A	2 MAN	Multi-Family
**	N/A	3 MAX	3
Rear Yard:	N/A	X FT MIN	32 FT
Side Yard:	N/A	X FT	N/A
Building Height:	N/A	35 FT MAX	35 FT
FAR:	N/A	X	N/A
Lot Occupancy:	N/A	60%	59%
Gross Building Area:	N/A	X	X SF
Pervious Surface:	N/A	10% (200 SF)	X% (X SF)
Parking:	N/A	1 Spaces	2 Spaces



1 COVER VIEW - BZA

	DZAU	ı	
- 1	l		

Sheet Number	Sheet Name
BZA01	COVER SHEET
BZA02	PHOTOS
BZA03	SITE PLAN
BZA04	PROPOSED 1ST FLOOR
BZA05	PROPOSED 2ND FLOOR
BZA06	PROPOSED 3RD FLOOR
BZA07	PROPOSED ROOF

DRAWING LIST - BZA

DRAWING LIST - BZA		
Sheet Number	Sheet Name	

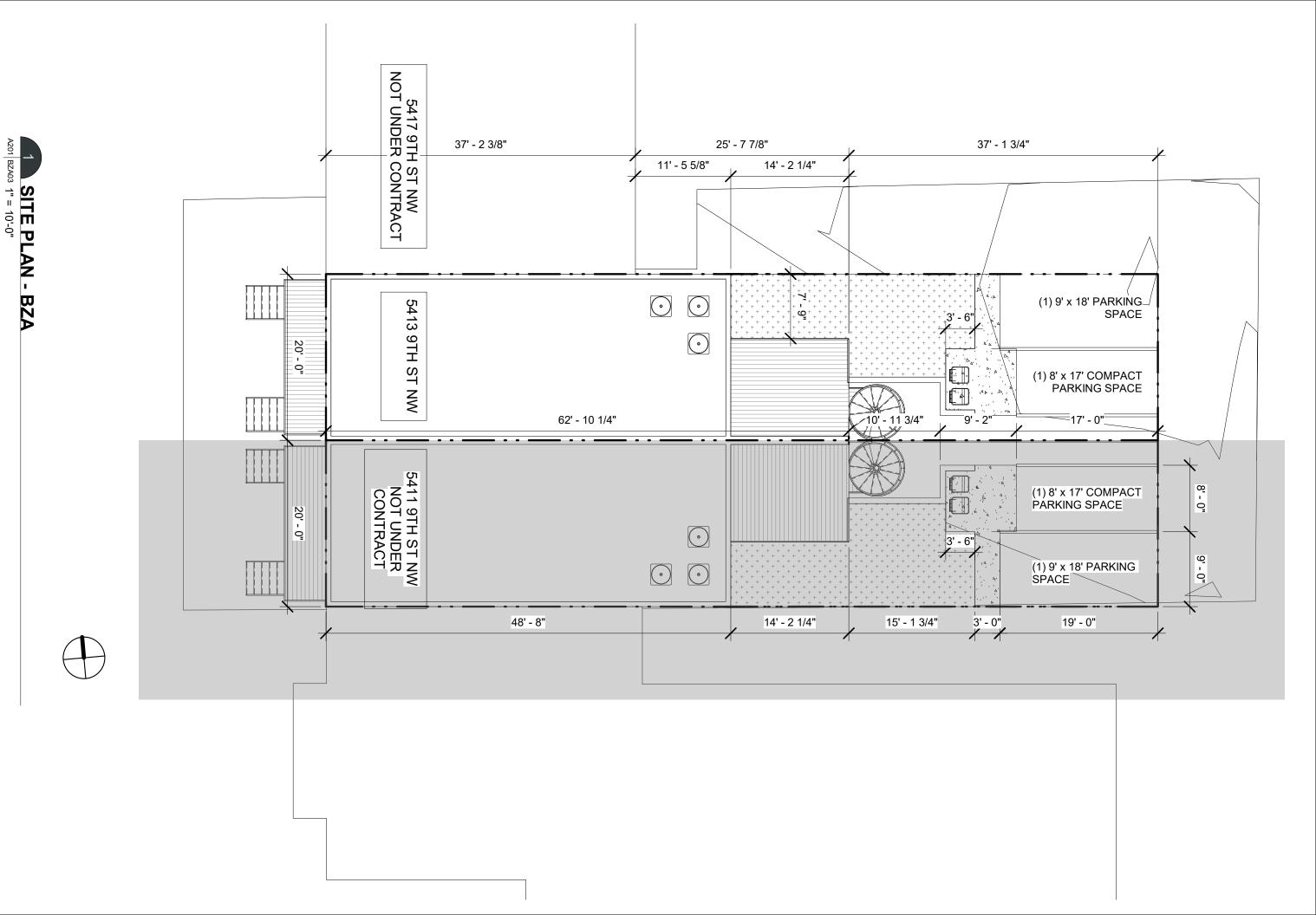
BZA08	BUILDING SECTION
BZA09	FRONT ELEVATION
BZA10	REAR ELEVATION
BZA11	EAST ELEVATION
BZA12	WEST ELEVATION
BZA13	SOLAR STUDY - SUMMER
BZA14	SOLAR STUDY - WINTER





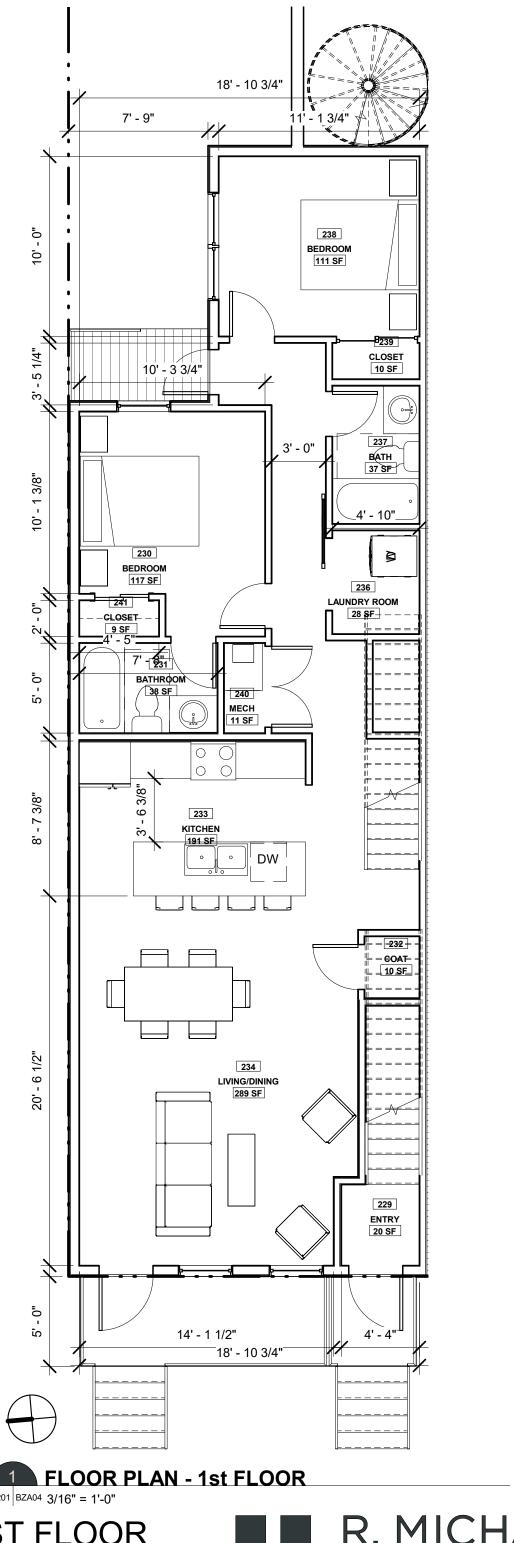
COVER SHEET





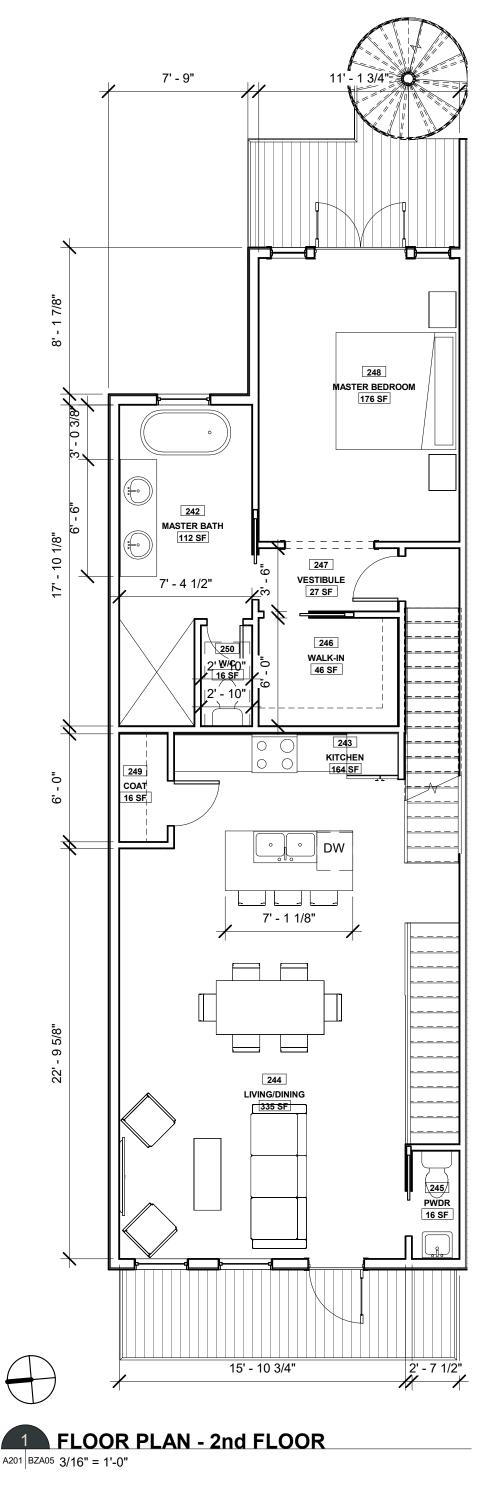






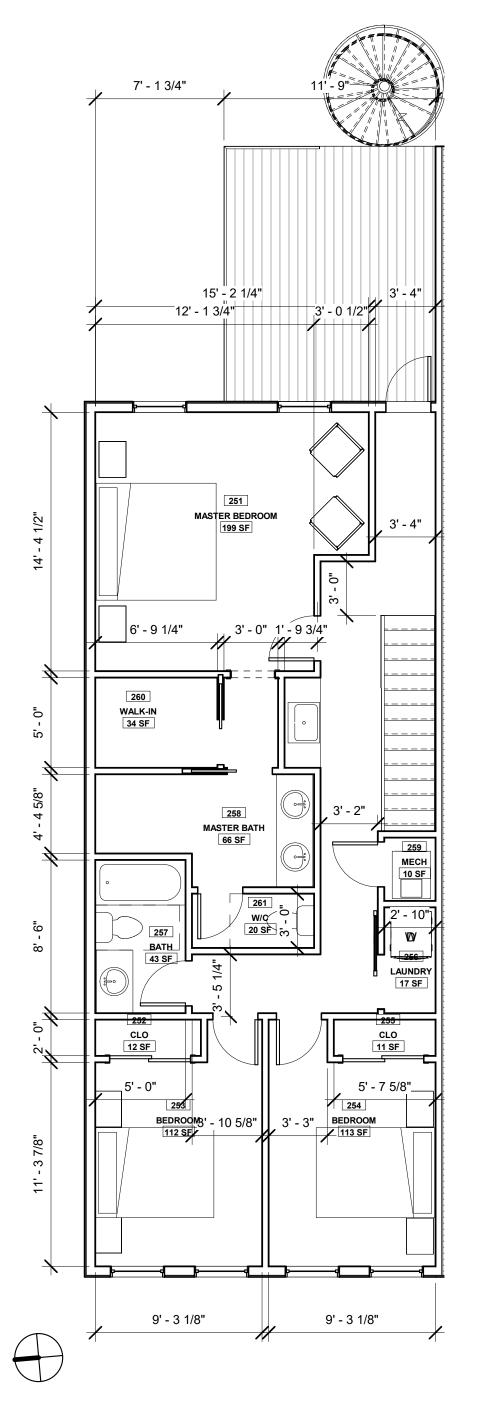
PROPOSED 1ST FLOOR



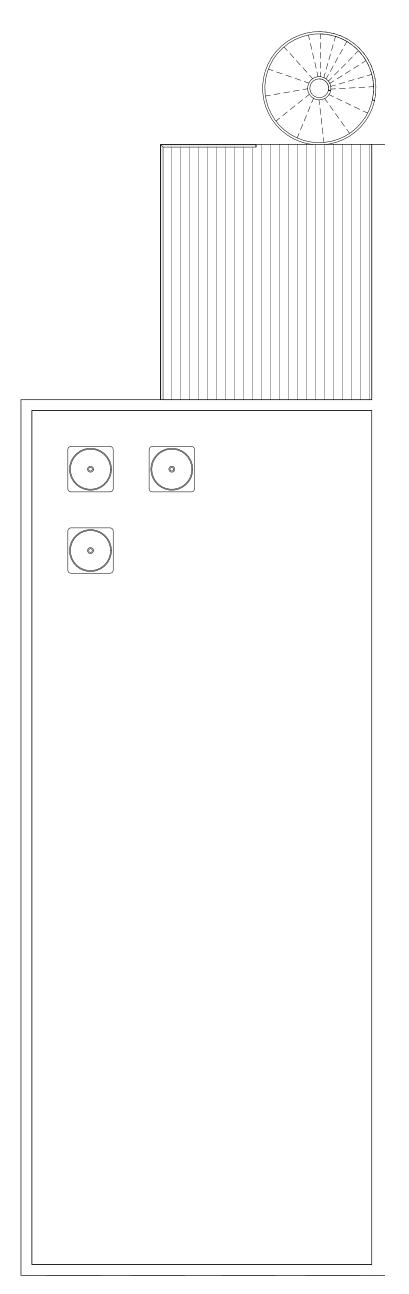




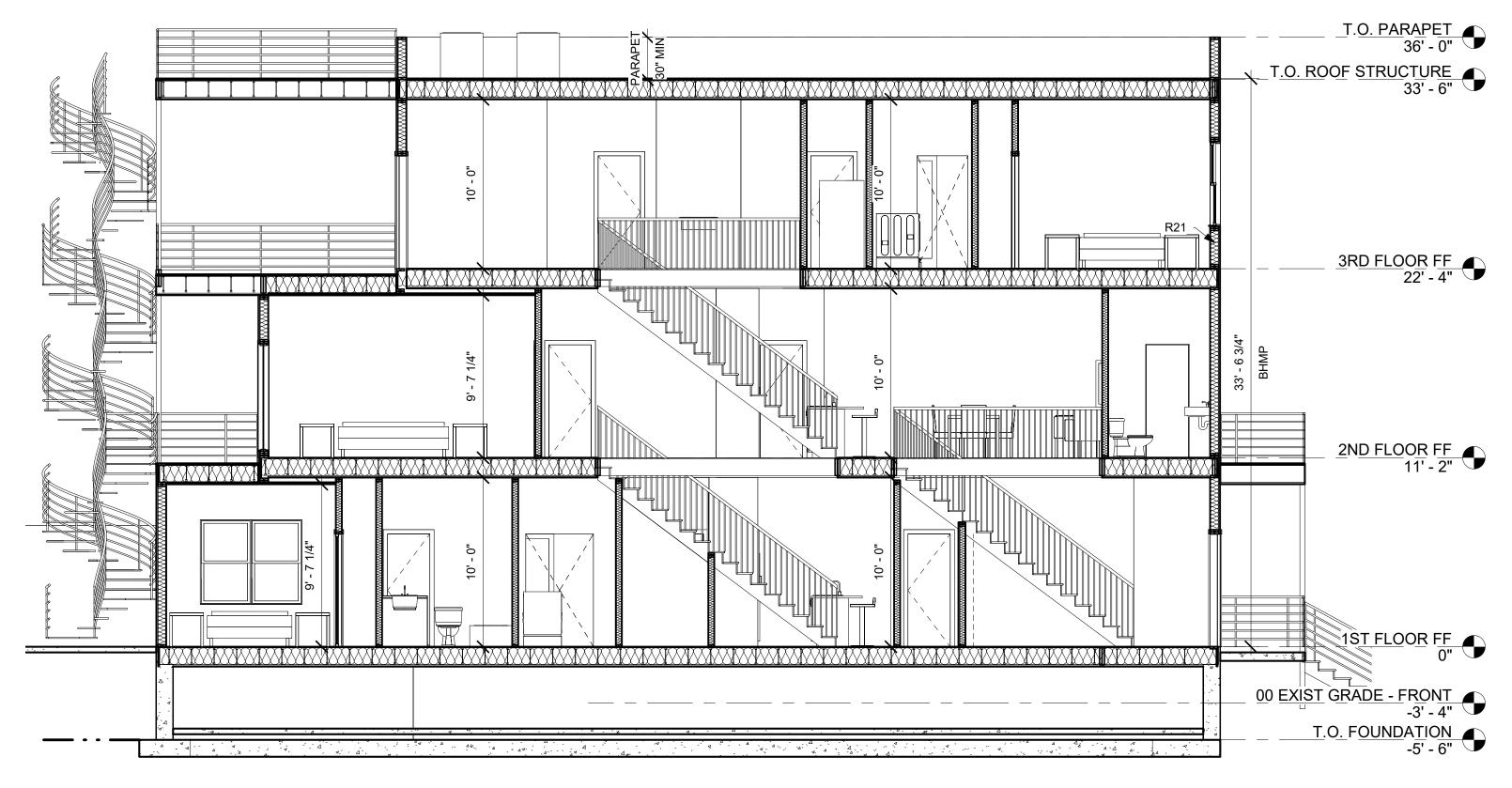








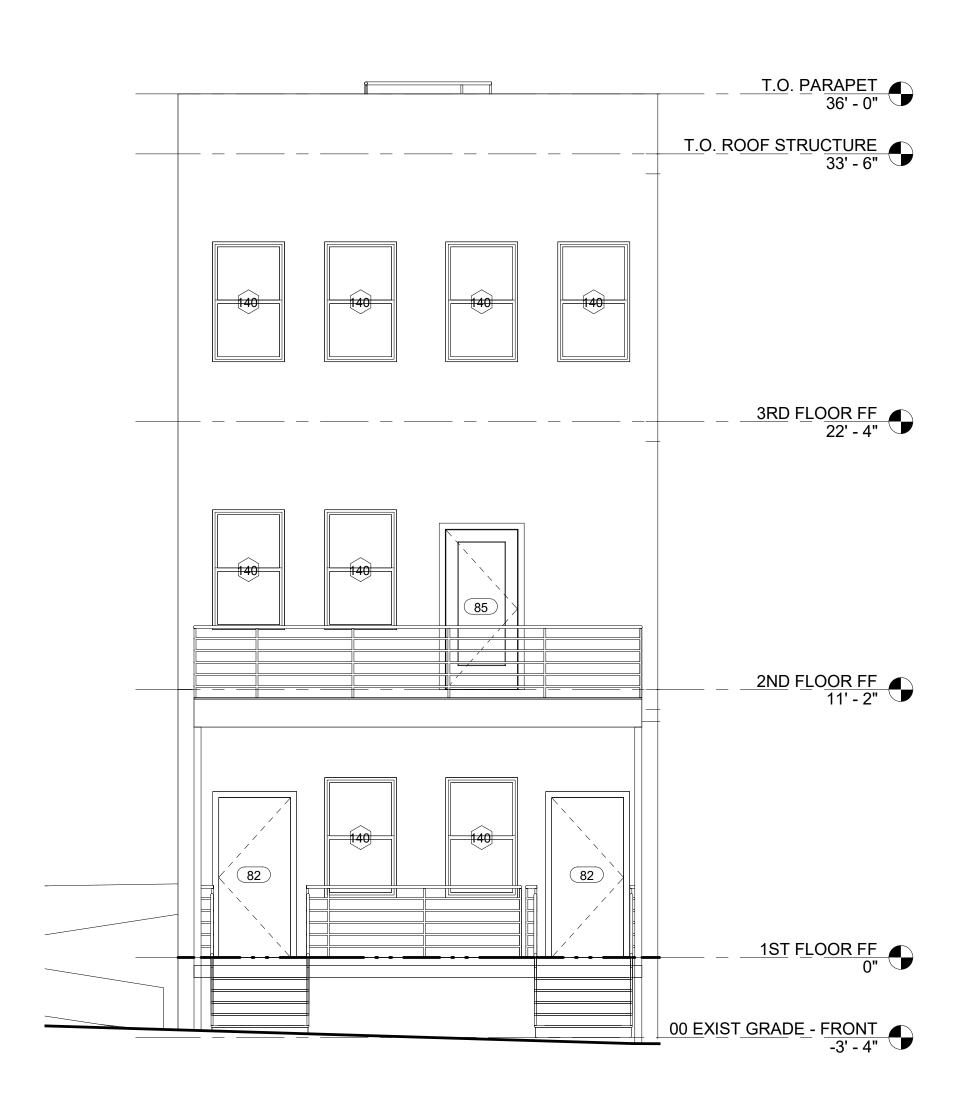




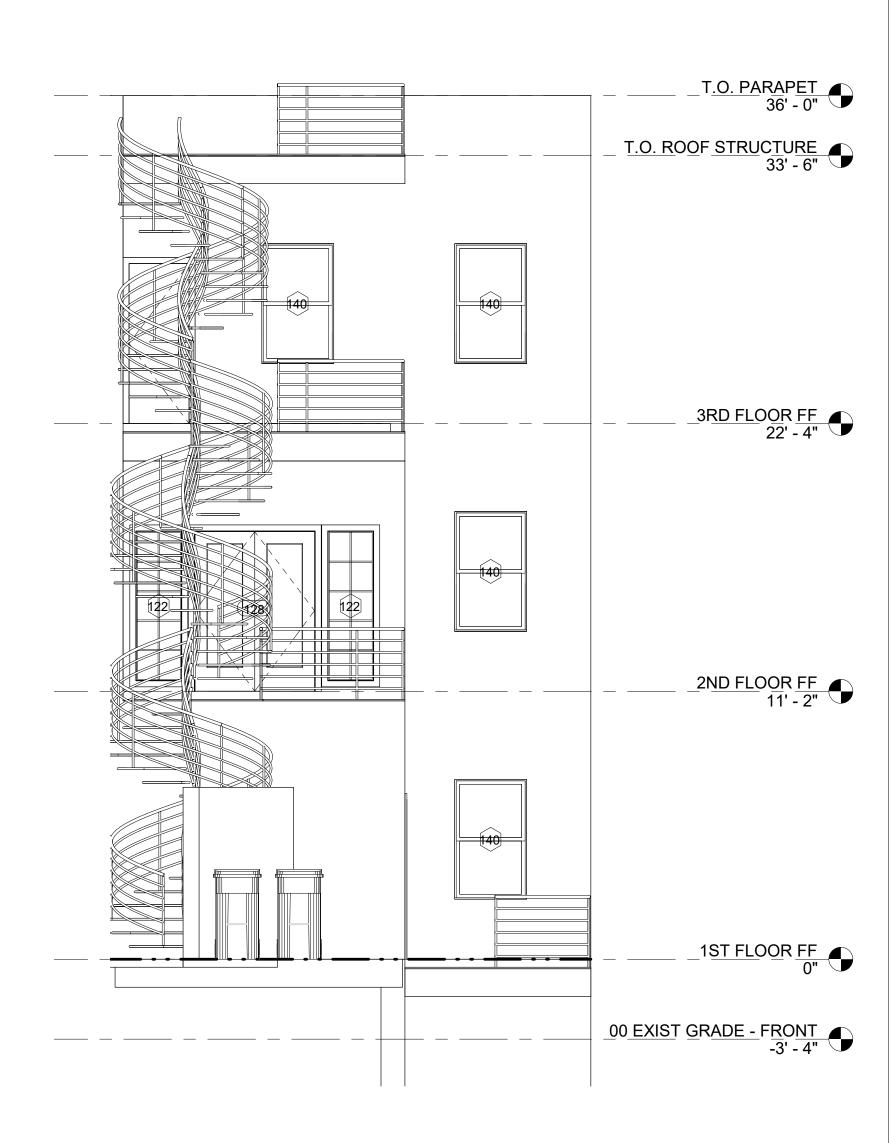


BUILDING SECTION

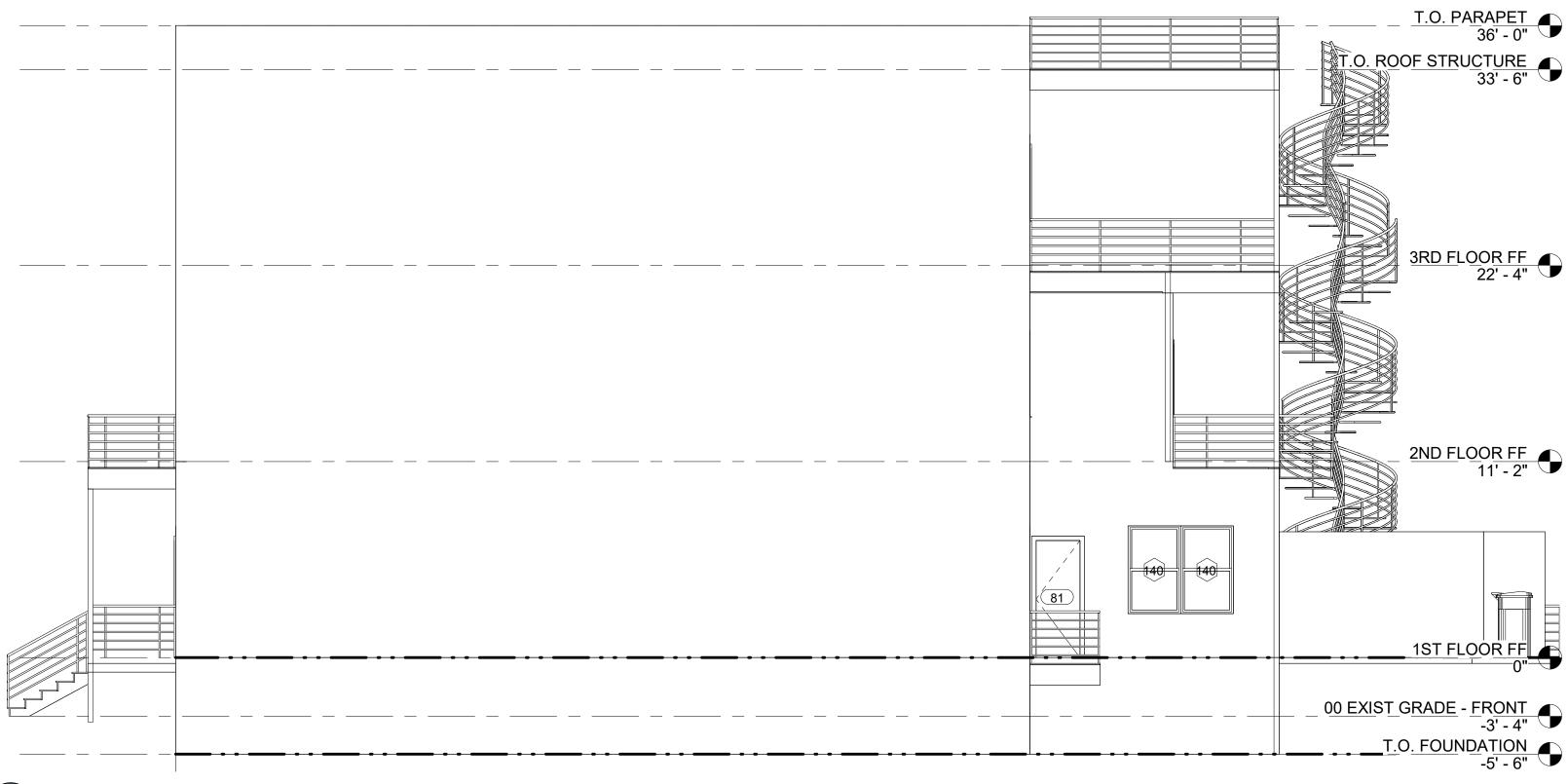












EAST - BZA

BZA11 3/16" = 1'-0"

EAST ELEVATION



